Rosa Anna Felip Ramon Barnadas


Centre Excursionista de Catalunya




Old facilities of the archive. 1924.



Lantern slide projector and glass slides



Collodions



Glass slides



Autochromes



Cyanotypes



Albumen prints

GISTAÍN



Juli Soler i Santaló. 1908



© Ton Abel and Josep Maria Sala. 2003

MONTE PERDIDO



Juli Soler i Santaló. 1907



© Ton Abel. 1999

SANT PERE DE RODES



Juli Soler i Santaló. 1905



© Ton Abel and Josep Maria Sala. 2003


CABDELLA



Juli Soler i Santaló. 1910



© Ton Abel and Josep Maria Sala. 2003



a tool to broadcast a photograhic archive in the 21st century

SUMART

pig. 2 рад 3 рад 4

aia. 5 pip. 5

nin 5 pig 5 pig 5 pig 5

pig. 9 pig. 9

pig. 10

-pig. 10 -pig. 11

pin. 11

pig. 11 .pig. 11

rector de l'Anxiu Potogràfic.

col·leccions iora / admissiona

Origin

.....

re åreen and los imetge dí usó.

obedca técniques.

m monthlinght

altres criticia.

de material.

antonimont dels fors. h fora.

a la conservació dels fors.

estructures i equipaments

dels fors que no s'avener a l'àrea.

a còpica de acourcial.

tolla i de la seva estructura

a Director de l'Ansiu Potogràfic. del Pla Director de l'Anxiu Potoprifie. ita del material del fora via Web.

CENTRE	FXCURSIO	NISTA DE	CATALUNYA
LENTINE			

PLA ESTRATÉGIC DE L'ARXIU FOTOGRÀFIC

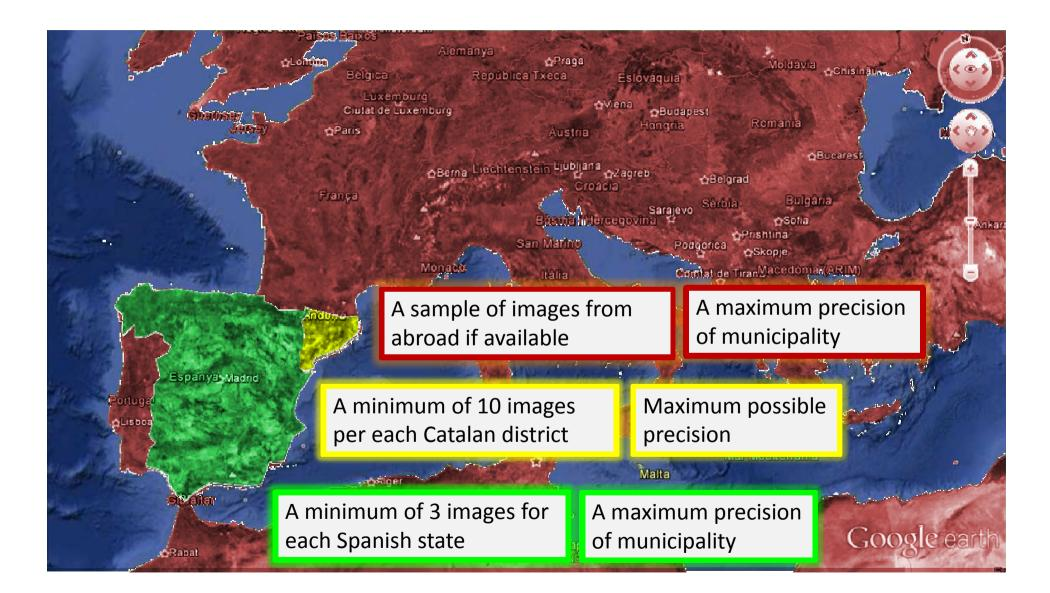


Manuel Castellet i Solanas Marc Jamal i Sales Ramon Barnadas i Rodríguez

-		-				-	a 11a		Jul/Des	Genjauny	
HER	LIDA		Ju/Dea	Gen/Juny	Ju/Des	Gen/Juny	Jul/Des	Gen/Juny	2009	2010	Jul/Dea 2010
		2006	2006	2007	2007	2008	2005	2009			2010
_	_										
_	_										
	- 1										
	_										<u> </u>
											1
_	_							<u> </u>			<u> </u>

les conjuntament amb el personal de l'AF, que continuará melitzant l'atendó al públic.

a tool to broadcast a photograhic archive in the 21st century



a tool to broadcast a photograhic archive in the 21st century

IMAGE FIELDS

o Place

(municipality/district, municipality/state or city/country depending on the case)

- o Date
- Author
- o **Title**

(attributed)

- Observations
- Source
- o Image reference
- Coordinates
- Link to the CEC web

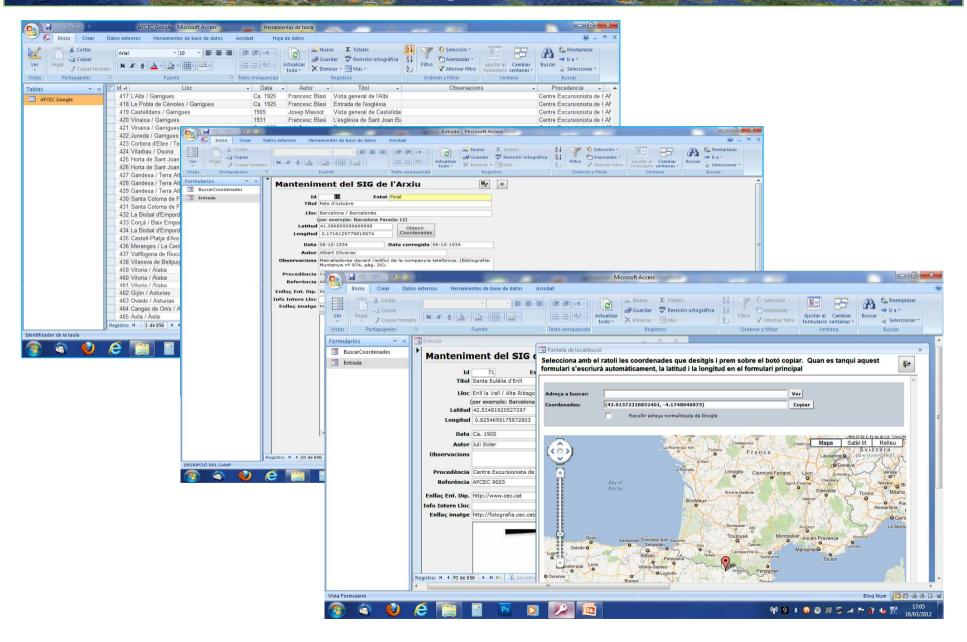
IMAGE LOCATION

The exact point where they were taken (Panoramio)

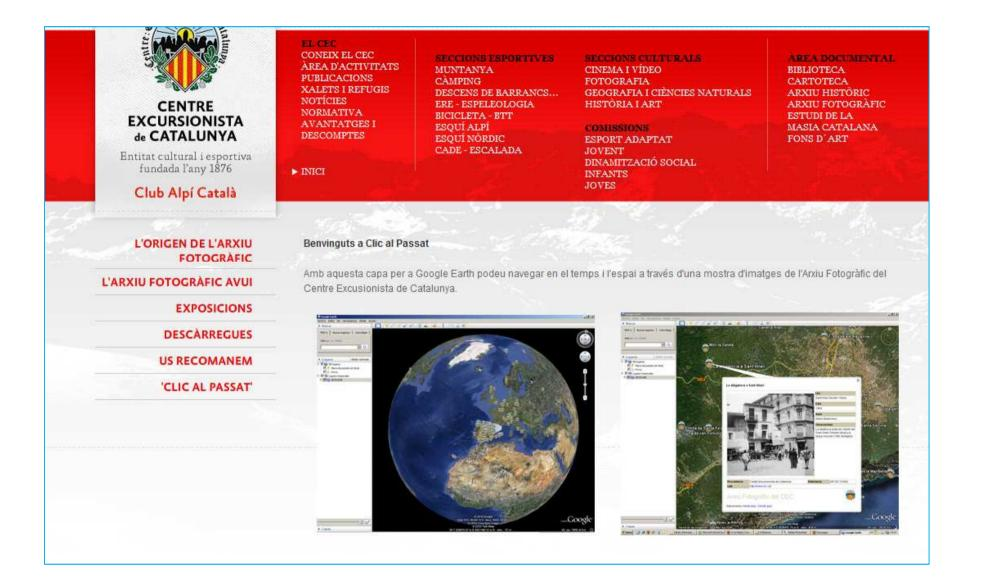
versus

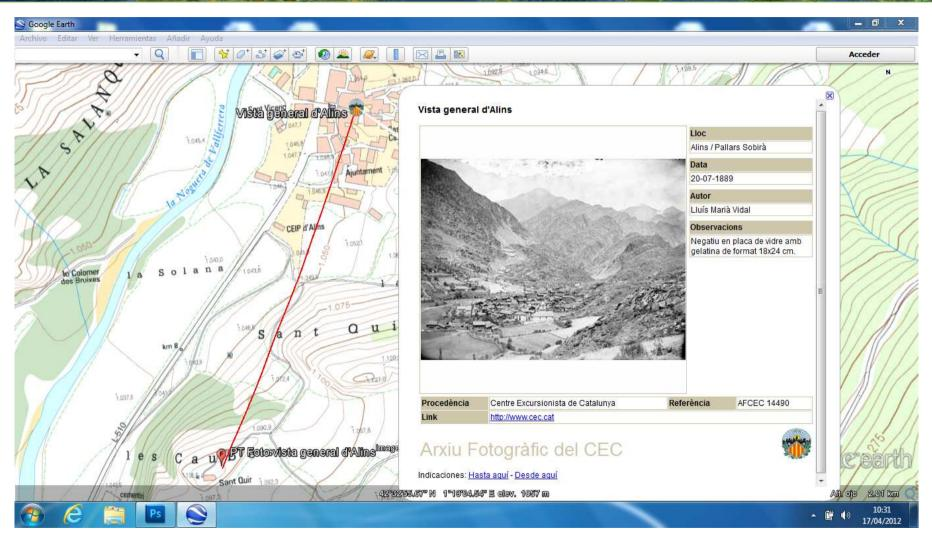
In reference to a significant point on the map, which can be identified in the photo (*Click the past*)

a tool to broadcast a photograhic archive in the 21st century



a tool to broadcast a photograhic archive in the 21st century





Coordinates to Click the past: 41° 32' 55.63" N; 1° 19'04.58" coordinates from point fhoto: 42° 32' 42.28 N, 1° 18' 56.07 E. Azimut 45° distance 460 metres



Autor:Lluís Marià Vidal (20-07-1889)



Autor: Carlos de León (31-03-2012)

Alins vista desde el cerro de San Quirico

- 1 Pico de Monteixo
- 2 Pico Gerri
- 3 Pico Palomer

Coordinates to Click the past: 41° 32' 55.63" N; 1° 19'04.58" coordinates from point fhoto: 42° 32' 42.28 N, 1° 18' 56.07 E. Azimut 45° distance 460 meters



Coordinates from point fhoto: 42° 32' 42.28 N, 1° 18' 56.07 E. Azimut 45^{°..} Same position, different photo